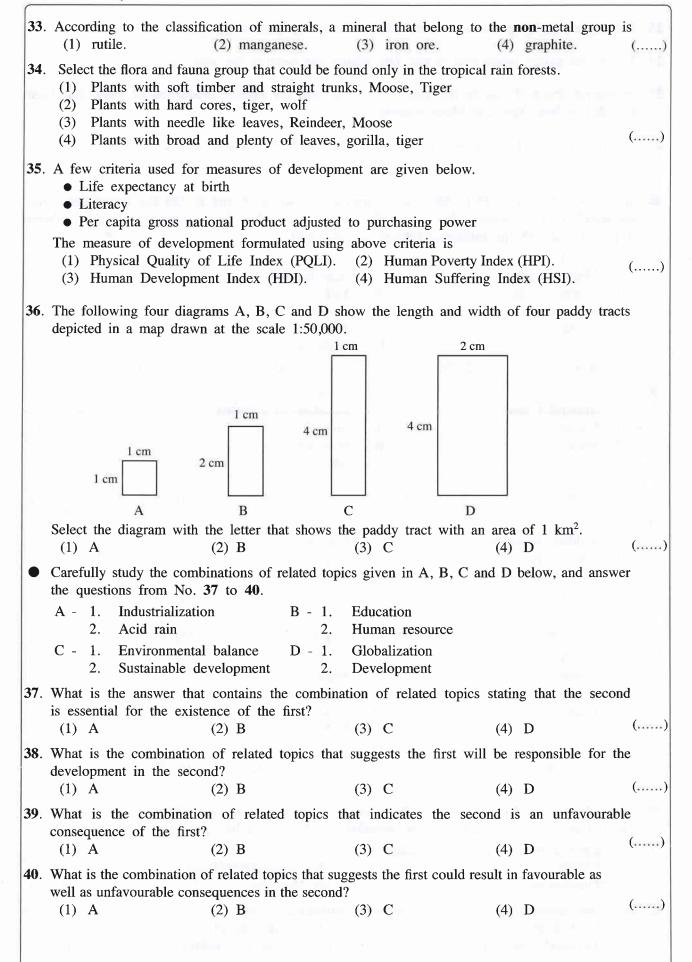
	ஜ @ கிමිකම් ඇව්රීන් / முழுப் பதிப்புரிமையுடையது /All Rights Reserved]						
	இருவல் நிலை கூடில் கையிலையிலையிலையில் குடுக்கு கான் குடுக்கு குடியில் குடுக்குக்கு குடியில் குடில் குடியில் குடுக்கு கிலையில் குடுக்குக்கு கிலையில் குடுக்குக்குக்கு கிலையில் குடுக்குக்குக்கு கிலையில் குடியில் குடியில் குடியில் குடியில் குடியில் குடுக்குக்குக்கு கிலையில் குடியில் குடியில் குடியில் குடியில் குடுக்குக்கு கிலல் குடுக்குக்குக்கு கிலல் குடுக்குக்குக்குக்குக்குக்குக்குக்கு கிலல் குடியில் குடியில் குடியில் குடியில் கிலல் கில						
	අධායන පොදු සහතික පතු (සාමානා පෙළ) විභාගය, 2018 දෙසැම්බර් கல்விப் பொதுத் தராதரப் பத்திர (சாதாரண தர)ப் பரீட்சை, 2018 டிசெம்பர் General Certificate of Education (Ord. Level) Examination, December 2018						
	தல் சிரம் பி. II புவியியல் I, II Geography I, II						
	පැය තුනයි மூன்று மணித்தியாலம் Three hours Additional Reading Time - 10 minutes						
	Use <b>additional reading time</b> to go through the question paper, select the questions and decide on the questions that you give priority in answering.						
	Geography I						
	<ul> <li>* This question paper comprises 40 questions.</li> <li>* Answer all questions on this paper itself in accordance with the instructions given for each question.</li> </ul>						
)	Select, from the answers given within brackets, the answer that suits the blank in each question from No. 1 to 10 and write it on the dotted line.						
•	Of the global water volume only exist as freshwater that can be used for human consumption. $(1\% / 2.5\% / 8\%)$						
•	The Earth is inclined to its orbital plane. $(12\frac{12}{2}^{\circ} / 23\frac{12}{2}^{\circ} / 66\frac{12}{2}^{\circ})$						
•	The water contained in the plant leaves adds to atmosphere through						
•	The Island of Madagascar is located in the continental shelf of						
•	The Lake Eyre is located in						
	The highest amount of paddy lands of Sri Lanka are located in district. (Kurunegala / Anuradapura / Ampara)						
	Of the districts of Sri Lanka where tea is grown, district is important for mid-country tea cultivation. (Nuwara-Eliya / Ratnapura / Badulla)						
	graphite from Sri Lanka. (Japan / China / United States of America)						
	* ·						

OL/2018/61/E-I, II - 2 -Read each statement from No. 11 to 15 and circle C if it is correct and circle W if it is incorrect. 11. Wheat is a major crop cultivated under plantation agriculture. C / W 12. About 28% of the cropland of Sri Lanka is devoted to coconut cultivation. **C** / **W** 13. China is the dominant country in the production and export of steel. **C** / **W C** / **W** 14. Radawadunna is of special importance for the mask industry in Sri Lanka. 15. Of the soil types of Sri Lanka, the Red Brown Earth is limited only to the dry zone. C / W In questions from No. 16 to No. 26 fill the blanks with suitable words. 16. The lowest amount about 5.2% of the total population of Sri Lanka is in the Province of ...... 17. The country with the highest human development among the SAARC countries is ..... 18. According to the classification of natural hazards earthquakes and Tsunami belong to the ..... hazard category. 19. The country where the Hekla volcanoe is located is ...... 20. The Great Barrier Reef is formed with ..... rocks. 21. The ...... forest which is located in South America is the largest rainforest in the world. 22. Sri Lanka has been divided into ..... tourism zones by the Tourism Development Board of Sri Lanka. To answer the questions from No. 23 to No. 26, use the graph given below. Production of Paddy in Yala and Maha Seasons in Sri Lanka, 2009 - 2017 Metric Tons 3150 Maha Yala (Thousands) 2900 2650 2400 2150 1900 1650 1400 1150 900 650 Year 2009 2010 2011 2012 2013 2014 2015 2016 2017 Source: Central Bank of Sri Lanka, Economic and Social statistics of Sri Lanka-2018

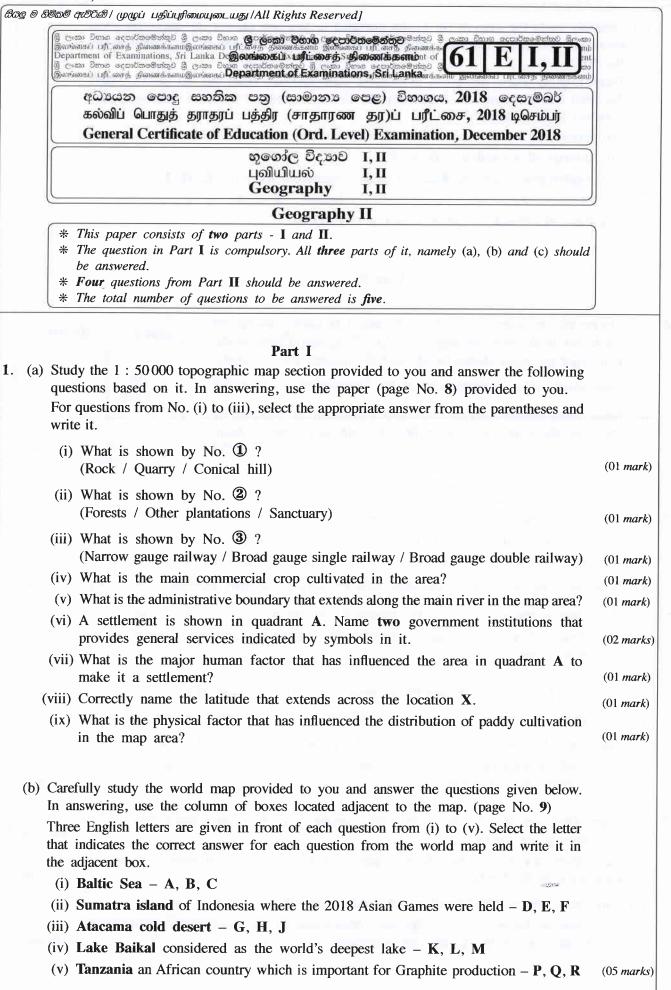
	/2018/6	1/E-I, H				- 3 -				f Peri	mit bi
23.	The l	nighest paddy pr	oduction in	n the N	/Iaha :	season h	as been in	the year .			
24.	The l	owest paddy pro	duction in	the Ya	ala se	ason has	been in th	e year			
25.		lative terms, it w led in both Yala				tha	at the highe	st product	ion of	paddy ł	as bee
26.	The v	videst gap in pad	dy product	tion bet	ween	Yala and	Maha seas	ons has be	en rec	orded in	the yea
•	then	estions from No. umber of the a	nswer that	shows	the o	correct o	rder when				
	A is	matched with th	e informat	ion giv	en in	column	<b>B</b> .				
27.		Α				В					
		Major oceans				Seas lo	cated				
	1.	Atlantic ocean			A -	Yellow					
		Indian ocean				Caribbe					
		Pacific ocean				Andama					
	5.	Tuenne occum				White s					
	(1)	B, C, A	(2) B,	C, D		(3)	C, D, A	(4)	D, B,	С	(
<b>28</b> .		Α				В					
		Mineral types				Locatio	n of depos	its			
		Kaolin			Α -	Bogala	- or orpos				
		Ilmanite				Pulmod	ieh				
						Eppawa			-		
	5.	Graphite									
	(1)	A, B, C	(2) C,	D, B	D -	Borales	gamuwa D, B, A	(4)	D, C,	Α	()
<b>.9</b> .		Α				В					
		Wildlife Reserv				Locatio	70		-8		
	1		es								
		National Parks				Uda wa					
		Strict Natural R	eserves			Weeravi					
	3.	Sanctuaries				Sinharaj					
					D -	Hakgala	l				
	(1)	A, C, B	(2) A,	D, B		(3)	B, A, C	(4)	B, C,	D	()
<b>80</b> .		Α				В					
		Country				Million	city				
	1.	United States of	America		A -	Philadel	phia				
	2.	Brazil			В-	Seoul					
	3.	South Korea			С-	Shangha	ai				
						Rio de					
	(1)	A, D, B	(2) A,	D, C			B, C, D	(4)	D, A,	В	()
•		A, D, B ach question from			selec						<ul> <li>Constraints (Constraints)</li> </ul>
		our answers given				er on th	e dotted li	ne provide	ed aga	inst it.	
<b>31</b> .		search centre for	pulses is	located	d in						
	(1)	Matale.				(2)	Angunakola	pelessa.			
	(3)	Gannoruwa.				(4)	Bataatha.				()
			a antain	turia t-	non - 1						
		the answer that	contains	iwo ty	pes of		•				
<b>32</b> .	/4 .	Cool ownenim				(2)	i-ronita had	salt			
<b>32</b> .		Coal, gypsum.					Granite, bas				, .
32.		Diamonds, dolor	nite.				Limestones,				(

OL/2018/61/E-I, II



OL/2018/61-E-I, II

- 5 -



3106

(c) Carefully study the map of Sri Lanka provided to you and answer the questions given below. In answering, use the column located adjacent to the map of Sri Lanka. (Page No. 9)

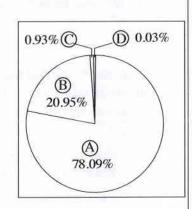
Three English letters are given in front of each question from No. (i) to (v). Select the letter that indicates the correct answer for each question from the map and write it in the adjacent box.

- (i) Kerawalapitiya, where a Thermal power station is located A, B, C
- (ii) District of Vavuniya D, E, F
- (iii) Agalawatte, where the Rubber Research Institute is located G, H, J
- (iv) Meetiyagoda, where a Kaolin deposit is located K, L, M
- (v) Pasikuda Beach, a tourist attraction P, Q, R

(05 marks)

## Part II

- 2. (i) The percentage values of major types of gases in the Earth's atmosphere are shown in the adjacent diagram as (A), (B), (C) and (D). Name the two major gas types shown by (A) and (B) respectively. (02 marks)
  - (ii) State three major characteristics of the Troposphere. (03 marks)
  - (iii) Name **three** human activities that have resulted in the pollution of the atmosphere and describe in brief the effects of one of them. (05 marks)



(i) Of the agricultural land use methods, name respectively, 3. (a) the mostly cultivated commercial grain crop in the world (02 marks)(b) the major grain crop grown as a labour intensive cultivation in Asian countries (03 marks) (ii) State three salient features associated with the commercial dairy farming in the world. (iii) (a) Name a place where a Paddy Research Institute is located in Sri Lanka. (b) Describe two salient features of the paddy cultivation practised in the Wet Zone (05 marks) of Sri Lanka. (02 marks) (i) Name two factors that influence the location of manufacturing industries. 4. (03 marks) (ii) State three environmental problems associated with the world's manufacturing industries. (iii) (a) Name two products associated with petro-chemical industry in Sri Lanka. (b) Briefly explain two advantages and one disadvantage that occur in the development (05 marks) of petro-chemical industry. (i) Name two crops that belong to the 'spice' group of the traditional minor export crops 5. (02 marks) cultivated in Sri Lanka. (ii) State three reasons for the attention paid to the development of minor export crop (03 marks) cultivation in Sri Lanka. (iii) (a) Name two non-traditional minor export crops of Sri Lanka. (b) Describe three measures that have been taken by the government of Sri Lanka (05 marks)to develop minor export crop cultivation.

6. 'Land' is very important among the natural resources of Sri Lanka and with the islands located around, it has a land area of 65610 km <sup>2</sup> .	
(i) Name two islands that belong to Sri Lanka.	(02 marks)
(ii) State three problems associated with the land use in Sri Lanka.	(03 marks)
(iii) State <b>three</b> land conservation techniques practised in Sri Lanka and briefly describe one of them.	(05 marks)
7. (i) Name respectively,	
(a) the continent in which about 60% of the world population is distributed.	
(b) the continent in which about 10% of the world population is distributed.	(02 marks)
(ii) State <b>three</b> special characteristics that could be found in the zones of population concentration of the world.	(03 marks)
(iii) (a) Name one physical factor and one human factor that have affected the uneven distribution of the world population.	
(b) Explain how physical factors have affected the distribution of population in Sri Lanka with the aid of two examples.	(05 marks)
<ul> <li>8. Five criteria used for measuring development are given below.</li> <li>Gross Domestic Product</li> <li>Real Gross National Product</li> <li>Human Development Index</li> <li>Rate of growth of Gross National Product</li> <li>Human Poverty Index</li> </ul>	
(i) Name two criteria that belong to the modern group of measures of development.	(02 marks)
(ii) It is essential to develop human resources in order to accelerate the development process of a country. Name three areas to which special attention should be focussed in the development of human resources in Sri Lanka.	(03 marks)
(iii) Of the three areas you have mentioned in (ii) above, describe in brief <b>two</b> measures that have been taken recently for the development in one of them.	(05 marks)

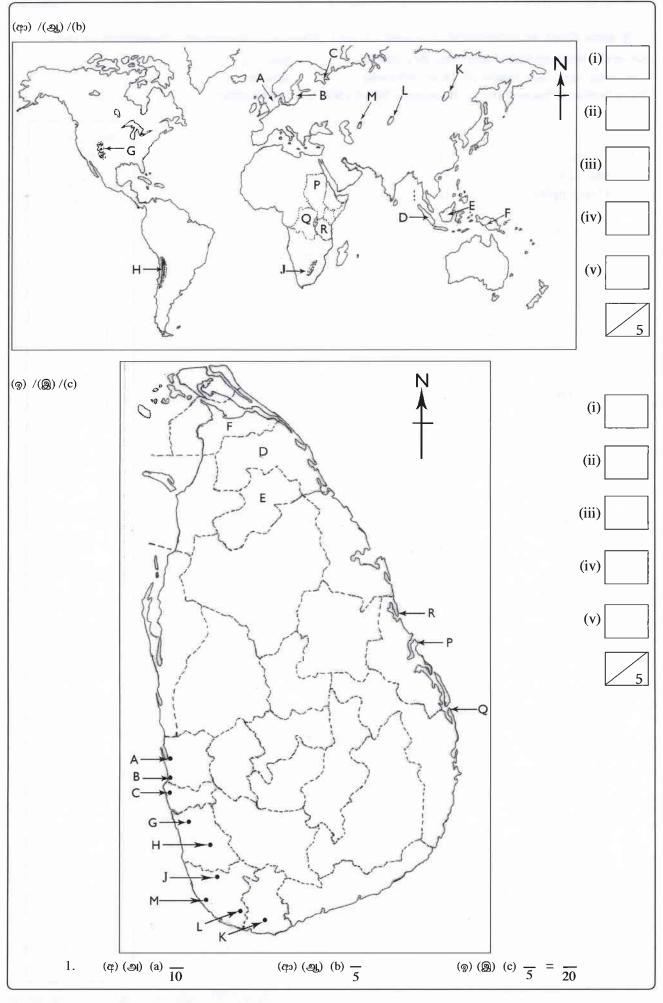
\* \* \*

- A. Land, A. Mark Manager, and M. T. Markell, Instanting, 1997, 1995, and 1995, 25 Markelli, Markell Constant, or Ang. A lond wave on Althon 4 Mark.
  - a had bady on general shift distribution much one
- A set of the base of the base
- (1) an iteration is a defined and the set is \$5. If the addition of a set of the set
  - and a second provide an a second provide a
  - a second at a factor definition of the second second fills are set and
    - - - and the second second
      - the second se

OL/2018/61/STE-I, II

අධනයන පොදු සහතික සல්ඛා් பொதுத் தராதரப்	පතු (සාමානප පෙළ) ද பத்திர (சாதாரண தர)ப	විභාගය 2018 දෙසැම්වර්	විහාග අංකය சுட்டெண்	nt of Examinations, Sri Lanka
(61) භූගෝල වි புඛ්யியல் Geograp		11 11 11		පරීක්ෂකවරයාගේ පුයෝජනය පිණිසයි. ufitessfim உபயோகத்திற்கு மட்டும் For Examiner's
<b>1.</b> (අ) /(அ) /(a)				Use Only
(i)				
(ii)				
(iii)				
(iv)				
(v)				
(vi)				
(vii)				
(viii)				
(ix)				

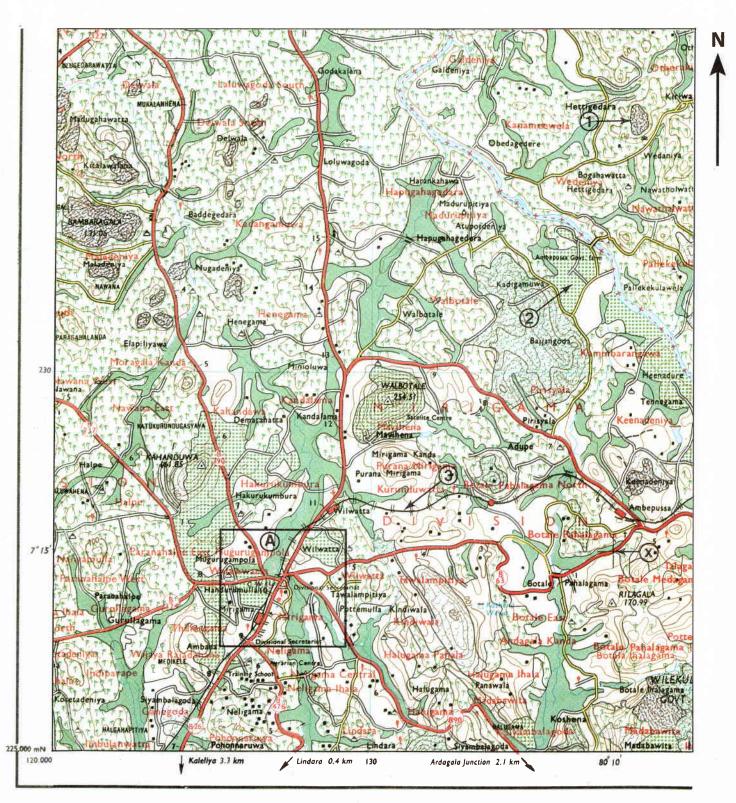
## OL/2018/61/STE-I, II



3105

අධායන පොදු සහතික පතු (සාමානා පෙළ) විභාගය, 2018 දෙසැම්බර් கல்விப் பொதுத் தராதரப் பத்திர (சாதாரண தர)ப் பரீட்சை, 2018 டிசெம்பர் General Certificate of Education (Ord. Level) Examination, December 2018

എത്വേ പ്പോല് II / പ്രഖീധിലര് II / Geography II



SCALE: 1:50000

(a) and (a) it is a second part of a links will be all

the fight open of the second second



110 R 1 1 1 10 W