

අධාාපන අමාතාාංශය සහ්ඛා அமைச்சு Ministry of Education

G. C. E. Ordinary Level | අ. கே. க. கூற்றை கேළ | 2022 (2023)

Student Seminar Series

ශිෂා සම්මන්තුණ මාලාව

Practice Paper | උපකාරක පුශ්න පතු

Geography spende Semb



Question Paper - I, II | පුශ්න පතුය - I, II (English Medium)





දුරස්ථ අඛහපන පුවර්ඛන ශාඛාව | ජාතික භාෂා හා මානව ශාස්තු ශාඛාව

Ministry of Education Distant Learning Promotion Branch G. C. E (O/L) examination – Supportive Seminar Series - 2022(2023)

61 - Geography I, II

Grade 11 English Medium Time – 3hrs

Geography I

Instructions:

- This paper contains 40 questions.
- Read the instructions given for each of the question and provide answers on the paper itself.
 - From the answers given in the parentheses, Select the answer that suits the blank in each question from numbers 1-5 and write it on the dotted line.
- 1. The surface area of the Earth is about kilo meter millions. (150 / 510 / 610)
- 2. Average temperature of the tropical area is above......degrees Celsius (18 / 27 / 32)
- 4. A higher percentage of hydro powered electricity is utilized for purposes (domestic /industries / commercial)
- 5. Summit was held in Rio De Janeiro in 1992. (Commonwealth / Earth / Stockholm)
- Read each statement from No 6 10 and circle **C** if it is Correct and Circle **W** if it is incorrect.
- 6. Though Sri Lanka is a small island, it has 133 river valleys.
- 7. Middeniya belongs to the minor coconut triangle in Sri Lanka. C/W
- 8. The boats produced in Sri Lanka are exported to countries such as Maldives,

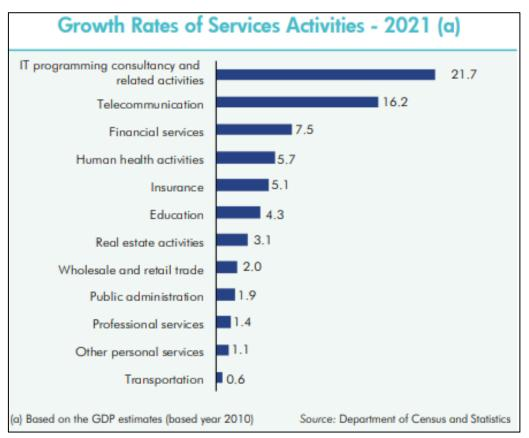
Singapore and India. C / W

9. There is a 5⁰ angular difference between Grid North and True North. C/W

10. Hybrid vehicles are suitable for saving fuel.

- In questions 11-15 fill in the blanks with suitable words.
- 11. Tasmania Island belongs to the continent of
- 12. Tea cultivation in Sri Lanka was started in..... Estate.
- 13. The total drainage pattern of Sri Lanka is a pattern.
- 14. Insecticide, medicines, chemical fertilizer etc. are produced underindustry.
- 15. The highest percentage of active volcanoes are found in thezone.

To answer the questions from 16 – 19 use the graph given below



- 16. shows the highest growth of services.
- 17. The lowest growth is shown by
- 18. The difference between the highest and the lowest service is
- 19. This type of graphs are known as..... graphs.

In questions from 20-24 two columns are shown as **A** and **B**. **On the dotted line write the number** of the answer that shows the correct order when the information given in column A is matched with the information given in column B provided against it.

20.	'A'	'B'		
	District	Paddy Cultivation	ı Zone	
	1. Batticaloe, Hambantota	A. Wet zone		
	2. Kaluthara, Rathnapura	B. Intermediate	zone	
	3. Badulla, Monaragala	C. Highlands		
		D. Dry zone		
1. ABC	2. BCD	3. CBD	4. DAB	()
21.	'A'	'B'		
	Crop	Main District		
	1. Paddy	A. Kalutara		
	2. Coconut	B. Kurunegala		
	3. Rubber	C. Chilaw		
		D. Kegalle		
1. ABD	2. BAD	3. BCA	4. DCB	()
22.	'A'	'B'		
	Country	Production centers of iro	n and stee	el
	1. China	A. South Manchuri	a	
	2. Japan	B. Birmingham		
	3. United Kingdom	C. Nagoya		
		D. Petersburg		
1. ACB	2. BDC	3. CDA	4. DBC	()
23.	'A'	'B'		
	River	Continent		
	1. Murray Darling	A. Europe		
	2. Mississippi	B. Australia		
	3. Niger	C. North America		
		D. Africa		

1. ABD	2.	BCD	3. CAB	4. DCB	()
24.	'A'			'B'	
	Hazard		Are	eas	
	1. Drought		A. Nort	h Atlantic Ocean	
	2. Cyclones		B. Pacit	fic Ocean	
	3. Wildfire		C. Cent	ral African Sahel area	
			D. Indo	nesia	
1. ADB	2.	BAC	3. CAD	4. DAC	()
• Select the	best suited ans	swer and wri	ite its number in t	the bracket provided i	in front, to
answer th	e questions 25	-37.			
25. Which of	these shows the	e structural fe	eatures of population	on?	
	Growth, Distribu			nder, Language	
	Gender, Age stru			e structure, Language	()
26. Which of	these is an imp	act of drough	it?		
1. Ir	mpact on soil ar	nd water sour	ces		
2. D	Destruction of ag	gro lands			
3. S	ubduction of la	nd			
4. Q	Quick death of the	ne plants in sl	opes		()
27. Mid cou	ntry tea cultivat	ions are foun	d in,		
1. N	Iuwara Eliya	2. Matara	3. Rathnapura	4. Badulla	()
28. The marit	time area of 200) nautical mil	es from the coast i	s known as,,	
1.]	Exclusive econo	omic zone	2.	Territorial sea	
3. 4	Adjoining sea		4.	Coastal belt	()
29. To popula	arize the usage	of organic fer	tilizer, a center ha	s been established in,	
	Dambadeniya	<i>G</i> : 11	,	2. Katugampola	
	Rajanganaya			4. Makandura	()

30. In International Trade, there are some coun	ntries which in	nport iron and steel wl	nile exporting	
them. Which answer shows such two cour	ntries?			
1. India, Thailand		2. China, South Korea		
3. China, India		4. Russia, China	()	
31. From the statements A to E, which ones s A. Laterite or Kabok mixed red B. 1900mm - 5460mm of rainfa C. Irrigated water D. 27° C of temperature E. Loam and laterite soil 1. A and D 2. B and C	soil all			
1. A and D 2. B and C	3. C and D	4. D and C	()	
32. If a square shaped plot of land with the are map, what is the length of one side of it in 1.4 2.6	-	kilo meters is shown 4. 16	on a 1:50000 ()	
33. Which statement shows only none – renev	wable resource	es?		
1. Fossil fuel, soil, wild life	2. Forests, f	ertile land, water		
3. Forests, fish, minerals	4. Fossil fue	el, forests, fertile soil	()	
 34. From the criteria given below, which two A. Mortality rate B. Life expectancy at birth C. Daily calorie consumption D. Literacy E. Health facilities 				
1. A and B 2. B and D	3. C and D	4. D and E	()	
35. Which sphere from the followings has no1. Troposphere3. Mesosphere	water vapor, c 2. Stratosph 4. Thermosp	ere	()	

36. Whic	ch volcano caused	the destruction of the	ne Pompeii city	in Italy?	
	1. Vesuvius		2. Etna		
	3. Fujiyama		4. Hekla		()
37. Whic	ch step can be prac	cticed to minimize f	loods?		
	1. Not constructi	ng reservoirs on hig	hlands		
	2. Collection of r	ain water			
	3. Making strong	wind barriers			
	4. Keep open the	river mouth			()
• Study	the pairs A, B,	C and D given belo	w to answer the	e questions from 38-4	0.
	A - 1. Life expec	etancy	B - 1. Usage	of carbonic fertilizer	
	2. Aged pop	ulation	2. Soil degradation		
	C - 1. Global wa	rming	D – 1. Ag	ging	
	2. Degradati	on of bio diversity.	2. Mi	igration	
38. Whic	ch pair causes an i	ncrease of the first t	o increase the so	econd,	
	1. A	2. B	3. C	4. D	()
39. Whic	h pair causes an i	ncrease of the first t	o decrease the s	econd?	
	1. A	2. B	3. C	4. D	()
40. Whic	ch pair does not sh	now any relationship	in between?		
	1. A	2. B	3. C	4. D	()

Geography - Paper II

Part I

- This paper contains **Part I and II**.
- The question in part I is compulsory. All the three parts, (a), (b) and (c) in it should be answered.
- Four questions should be answered from part II.
- 1. (a) Study the 1:50000 map extract to answer the questions given. Use the paper provided to write answers.
 - i. What is the feature shown by the line A B?

(spur / valley / escarpment)

(01 mark)

ii. What is the feature shown by the line E - F

(foot path / water shed / undulating land)

(01 mark)

iii. What is the feature shown by the line G - H

(conical hill/gentle slope / gap)

(01 mark)

- iv. Along the C-D line, find,
 - a. A physical feature

b. A cultural feature

(02 marks)

v. Write **two** features shown in the inner border.

(02 marks)

vi. What is the boundary shown by 'X'?

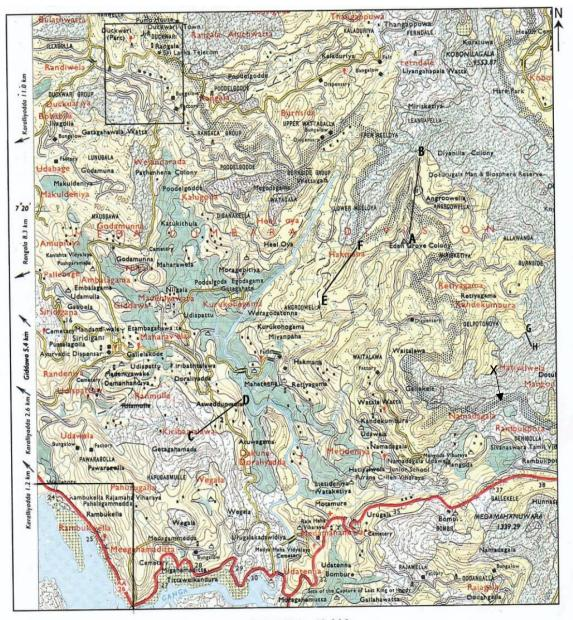
(01 mark)

vii. State **two** human activities taking place within the square in the South West corner.

(02 marks)

Geography II

1. (a)



SCALE 1: 50,000

Geograp	hy II	
1· (a)		
I.		
II.		
III.		
IV.		
V.		
VI.		
VII.		
		10

(b) Study the map of the world provided to you to answer the questions given. Use the column next to the map to write answers.

Refer the letters on the world map and select the correct letter out of the three letters given at the end of each statement to answer the questions (i) - (v). Write the answers in the column next to the map.

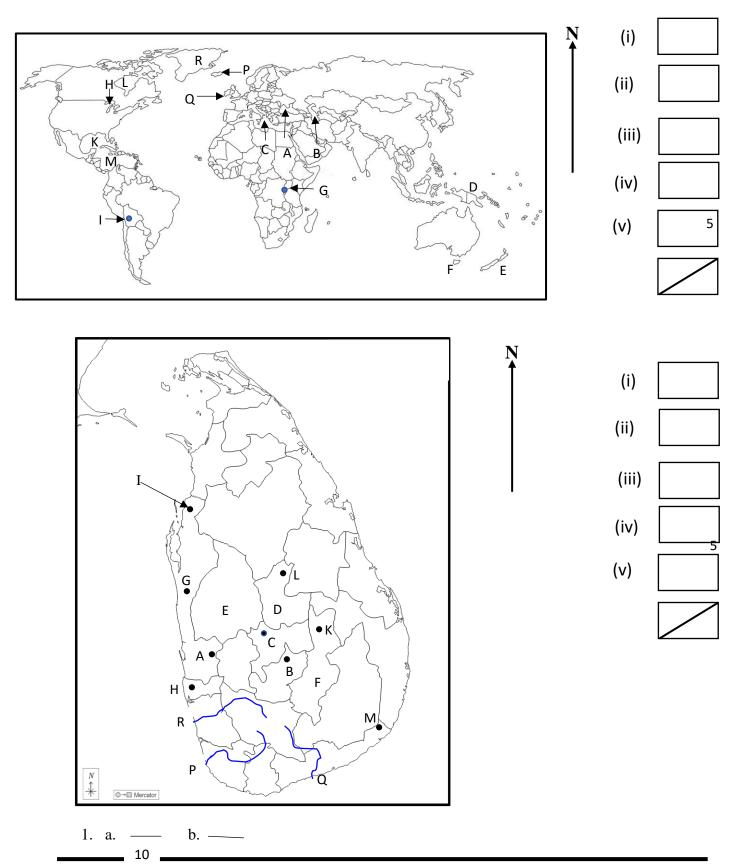
(i) 'Balck Sea' which is partially surrounded by water (A) (B) (C)
(ii) 'New-Zealand', a pioneering country in Dairy farming. (D) (E) (I
(iii) 'Titicaca', the lake located at the highest altitude.

- (iv) 'Bay of Mexico', where Hurricanes occur. (K) (L) (M)
- (v) 'Iceland' in which volcano Hekla is located. P Q R
- (c) Study the map of Sri Lanka to answer the questions provided. Use the column next to the map to write answers.

Refer the letters on the map of Sri Lanka and select the correct letter out of the three letters given at the end of each statement to answer the questions (i) - (v). Write the answers in the column next to the map.

(i) 'Gannoruwa', where an Agro Technology Park is located in (A) (B) (C)
(ii) 'Matale' district, where the Minor export crop research institute is located in (D) (E) (F)
(iii) 'Sapugaskanda', where the petroleum refinery of Sri Lanka is located in (G) (H) (I) (iv) 'Ritigala', a Strict Natural Reserve is shown by (N) (N) (V) 'Kalu ganga', a river that floods often, is shown by (P) (Q) (R)

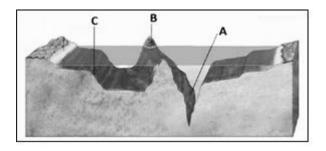
(b)



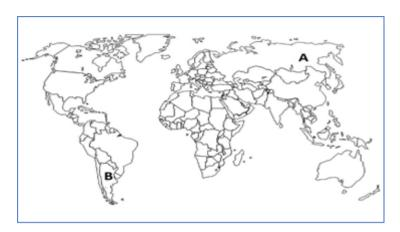
10

Part II

- 2. (i) Name the largest and the smallest continents respectively. (2 marks)
 - (ii) Name one country located in each of the following continental shelves.
 - a) In Asian continental shelf -
 - b) In Australian continental shelf -
 - c) In African continental shelf (3 marks)
 - (iii) a) Name the features indicated by A, B, and C in the given picture of the Ocean bed

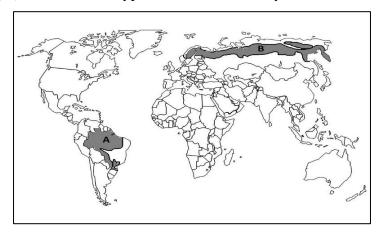


- b) Explain **two** occasions where humans utilize oceans and seas as a resource. (5 marks)
- 3. (i) a. One Asian country that cultivates paddy.
 - b. One country outside Asia which cultivates paddy. (2 marks)
 - (ii) Write **three** special characteristics of paddy cultivation. (3 marks)
 - (iii) a. Name the **two** countries indicated by 'A' and 'B' in the map, which cultivate wheat,



b. Explain **two** reasons that have caused wheat to become an important crop in the world agriculture. (5 marks)

- 4. (i) Name **two** Manufacturing Industries in the world. (2 marks)
 - (ii) State **three** types of ships that are built for various purposes. (3 marks)
 - (iii) Name and explain briefly **two** problems related to Energy in the manufacturing industry of the world. (5 marks)
- 5. (i) Name **two** types of Graphite found in Sri Lanka. (2 marks)
 - (ii) Mention **three** economic benefits of tourism to a country. (3 marks)
 - (iii) Explain **three** facts with examples to show the steps taken by the government to uplift the Cottage Industries as a Regional development of a country. (5 marks)
 - 6. (i) Write the classification of how Man obtains Natural resources? (2 Marks)
 - (ii). Name **three** types of water distribution on the Earth. (3 marks)
 - (iii) Name the **two** types of forests shown by A and B in the given map.



- b) Briefly explain **three** problems faced by the forests and the wild animals at present. (5 marks)
- 7. (i) Name **two** indicators used to measure Development. (2 marks)
 - (ii) Mention **three** benefits of knowledge-based development and Information & Communication Technology to the human society. (3 marks)
 - (iii) Name and briefly explain **three** sources to acquire Information and

 Communication Technology knowledge. (5 marks)

8. (i). Mention two human activities that harm the environment. (2 marks)
(ii). State three impacts of Global Warming. (3 marks)
(iii) Write three measures you can take to minimize climatic change. (5 marks)