

## **Department of Provincial Education - NWP**

# Third Term Test - 2019 Geography - I

Name/No:

**Grade 11** 

Time - 3hours

	This paper consists with 40 questions.  Answer all the questions using the given guidelines on this paper itself.	
•	Select the most suitable answer on the given space for question no. 01 to 10.	
01	The difference between the temperature of day and night is at a higher level can be seen	
02	The extends between the depth from 640Km to 2900Km of the	Earth.
	(upper mantle/ Lower mantle/ Outer core)	
03	The process of photosynthesis which is necessary for the existence of man occurs	
04	Latitudinal extent of	)° - 50°
05	Cultivation of crops like Coffee, Pepper, Betel in Sri Lanka is Known crops. (estate plantation/Minor export/main export)	wn as
06	Boats produced in Sri Lanka are bought by	
	(South Korea/Netherland/United States)	
07	The highest number of the labour force in Sri Lanka employees in thesector. (Agricultural/industrial/service)	•••••
08	is needed to make high quality por	rcelain.
	(Feldspar/Kaolin/Clay)	
09	Central African Sahel zone is mostly affected by in the	world.
	(droughts/cyclones/thunderstorms)	
10	According to 1:50,000 scale, the extent of the mapped area is	
	(80cm x 50cm/40cm x 25cm/50cm x 25cm)	
•	If the following statements are correct circle 'T' if not circle 'F' for question no 11 to 15	5.
11	Areas in the southern pole is colder than the nothern pole of the earth	(T/F)
12	Depressions filled with freshwater located on the land are known as lakes and certain la filled with sea water are considered as inland seas.	kes are (T/F)
13	People in the northern part of Sri Lanka use water from tube wells, deep wells, and use water for cultivation.	ground (T/F)
14	Cyclones are knows as willy - willy in the pacific ocean close to the Philippine islands.	(T/F)
15	Increase of population at present is higher in the districts in dry zone than the districts in zone in Sri Lanka.  01	the wet

	the number of the ar	nswer on the given spa	ce.				
16	A			В			
	Geographical featu	res		Continents that they are located			
	1. Nullabar plain			A Africa			
	2. Nijar river			B Australia			
	3. Apinaine mour	ntains		C Asia			
				D Europe			
	(1) CBA	(2) BAD	(3) CAD	(4) DCB ()			
17	A			В			
	Basic Rocks			Secondary rocks			
	1. Igneous			A Nice, Marble			
	2. Sedimentary			B Lime stone, Gypsum			
	3. Metamorphic			C Granite, Basalt			
				D Dolomite, Gabro			
	(1) CBA	(2) ADC	(3) CAD	(4) BCA ()			
18	A			В			
	Densely populated	areas		Country they are located			
	1. Eastern Asia			A China			
	2. South and Sout	th East Asia		B Norway			
	3. North western	Europe		C United Kingdom			
				D India			
	(1) DAB	(2) ADC	(3) ADB	(4) CAB ()			
19	A			В			
	Countries that cotto	on is cultivated		areas			
	1. United States of	of America		A Yensi			
	2. Australia			B New castle			
	3. China			C Panjab			
				D Tecsas			
	(1) BDA	(2) DBC	(3) ADC	(4) DAB ()			
20	A			В			
	Power station			located at			
	(1) Hydro power s	station		A Norochchole			
	(2) Wind power sta	ation		B Baruthakanda			
	(3) Thermo Power	station		C Lakshapana			
				D Puttalam			
	(1) DCA	(2) ADC	(3) CDA	(4) ACB ()			

 $There \ are \ two \ parts \ A \ and \ B \ for \ question \ no. \ 16 \ to \ 20. \ Match \ them \ with \ their \ relationship \ and \ write$ 

Complete the blanks using suitable word for question no. 21 to 25. 21 tropic of Capricorn. 22 According to the human development index countries of the world can be categorized under ......groups. 23 The Earthquake region from Alaska in the North America to South America and from Newzeland to Japanese Islands through Alaska is known as ..... 24 ..... is the metalic mineral among the minerals iron ore, coal, and graphite. The ...... graph is most suitable to represent data like composition of 25 ethnic groups of a country, religious composition, and export and import composition. Use the cross selection pictures to answer the questions for 26-30. В  $\mathbf{C}$ Α D Е 26 Picture A shows a slope. 27 The picture ...... shows the slope that helps to create a waterfall. 28 29 Picture D shows the relief feature Relief feature shown by picture E is known as ...... 30 Select the correct or most suitable answer for question no. 31 to 40 and write the number of the answer on the given space. 31 What are the rock layers that help to deposit ground water. (3) Gabro (.....) (1) Lime stone (2) Granite (4) Nice 32 A green house gas that helps to increase the global temperature is, (1) Oxygen (2) Nitrogen (3) Carbon dioxide (4) Hydrogen (.....) 33 The drinage pattern that create through the Transverse valley and the longitudinal valley is, (1) Radial (2) Dendritic (3) Trellis (4) Annular (.....)

34	A tangible and intangible	e cultural heritage in Sri	Lanl	ka are shown respec	ctivel	y,							
	(1) National parks - hur	nanity	(2)	Sigiriya - Temple of the tooth relic									
	(3) Hospitality - Old cit	(4)	Kindness - Human respect			()							
35	The harvest that yield from	om one unit of land is hig	gher i	n Sri Lanka. This c	an be	seen in,							
	(1) Wet zone		(2)	Dry zone									
	(3) Intermediate zone		(4)	Mountainous area	()								
36	The natural disaster that can be identified from sattelites before occuring a disaster is,												
	(1) Bush fire	(2) landstides	(3)	Cyclones	(4)	droughts	()						
37	According to the internatis,	tional ocean law, territo	orial s	sea limit of Sri Lan	ka is :	from the coa	stal line						
	(1) 12 nautical miles		(2)	24 nautical miles									
	(3) 22 nautical miles		(4)	200 nautical miles (									
38	What is the crop that is grown well in the caboc mixed red soil?												
	(1) Tea	(2) Paddy	(3)	Rubber	(4)	Coconut	()						
39	According to the disaste to the hazard is done in the	•	surin	g the protection of	the co	ommunity s	ubjected						
	(1) Preparation	(2) Response	(3)	Recovery	(4)	Mitigation	()						
40	Use the following inform	stion no. 40.											
	A - use solar power												
	B - degradble of fossil fuel												
	C - increase the global warming												
	D - occur radical c	limatic features											
	The two statements that	increase one factor affection	cts to	other factor directl	y are,								
	(1) B and C	(2) C and D	(3)	C and $A$	(4)	A and B	()						



### **Department of Provincial Education - NWP**

## Third Term Test - 2019 Geography - II

### Grade 11

#### Name/ No.

- This paper consists with two parts paper I and II
- The question in part I is compulsory. You must answer the 3 parts A, B, and C in this question.
- Answer only 4 questions from part II

#### Part I

- 01 (A) Study the given part of the 1:50,000 topographic map and answer the following questions. Use the given paper to answer the questions select and write the answer from brackets for question no. (i) to (v). What is the topographic feature shown by AB line? (i) (Embankment/valley/spur) (1 mark) (ii) What is shown by the line CD? (Gentle slope/Escarpment/Concave slope) (1 mark) (iii) What is shown by letter 'F'? (sanctuaries forest reserves/Rock outcrop/chena) (1 mark) (iv) What is shown by the dotted line shown from G to H? (tunnel/water divide/foot path) (1 mark) (v) What is the natural vegetation that can be seen abundantly in the mapped area? (1 mark) What is the main drinage pattern that can be seen in the mapped area? (1 mark) (vii) Write the letter that is shown the highest elevation among the areas shown by letters J,K,L (1 mark) (viii) If the following statements are correct write "T", if not write "F" according to the mapped area.
  - (a) In most of the land, paddy is cultivated in the terraced method(b) Sand bank is shown by letter "E"(......)
  - (c) Tea plantation is the commercial crop that is mostly spreaded in the mapped area.

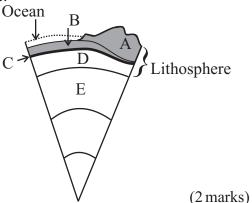
(.....)

- (B) Stydy the given map of the world carefully and select the correct letter among the given 3 letters, Write in the given cage.
  - (i) The grate Barrier coral reef -A,B,C
  - (ii) Amerzon forest D, E, F
  - (iii) Piranees mountain G, H, J
  - (iv) Thar desert K, L, M
  - (v) Kongo river P, Q, R

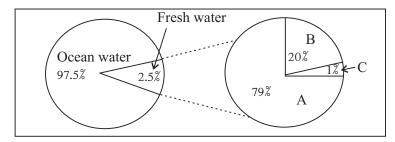
- (C) Study the given map of Sri Lanka carefully and select the correct letter among the given 3 letters. Write it in the given cage.
  - (i) The ground water deposit in Vanathavilluwa A, B, C
  - (ii) Sinharaja rain forest D, E, F
  - (iii) Fresh water fish breeding center in Dambulla G, H, J
  - (iv) A mine of Felspa in Kochchikade K, L, M
  - (v) The district that has the lowest density of population Mulativ P, Q, R (5 marks)

#### Part II

02 Following is the picture of the structure of the Lithosphere.



- (i) Name the parts shown by letters Band D respectively.
- (ii) (a) What is the boundary that seperate the crush and the mantle of the Earth shown by letter C? (1 mark)
  - (b) Write 2 specific features of the crust of the Earth (2 marks)
- (iii) (a) Write 2 uses of the Lithosphere of the Earth to the man. (2 marks)
  - (b) Explain 2 environmental affects to the Lithosphere due to human activities. (3 marks)
- 03 Following figure shows the distribution of water on the Earth.



- (i) Select the two letters among A, B and C that 'one shown the water in lakes, rivers and ponds and the ice caps and glaciers. (2 marks)
- (ii) (a) What is the part from B and C that is caused the pollution mostly at present?
  - (b) Explain 2 reasons briefly that are caused for pollution. (3 marks)
- (iii) Write 3 steps that can be taken to avoid the arising problem of the scarcity of pure water in the world and explain one of them. (5 marks)

- 04 Soil is very useful and essential resource for humans. The existence of the plants and animals are depended on this soil layer.
  - (i) Name 2 factors that contribute to the formation of soil.

(2 marks)

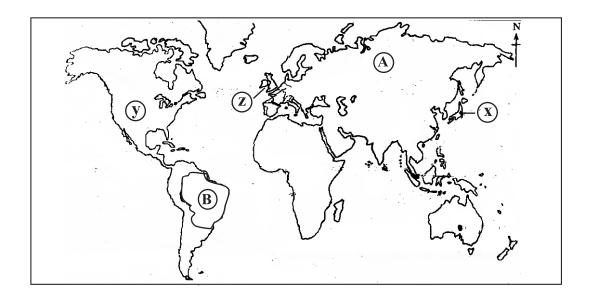
- (ii) (a) Name the soil group that can be seen abundantly in the dry zone.
  - (b) Name the soil group that can be seen abundantly in the wet zone.
  - (c) Name the soil group that can be seen in the coastal strip from Puttalam to Mulativ.

(3 marks)

- (iii) (a) Name 2 problems in utilization of soil.
  - (b) Explain 2 methods of conservation of soil.

(5 marks)

05 Manufacturing industries occupy a very important place among economic activities of man.



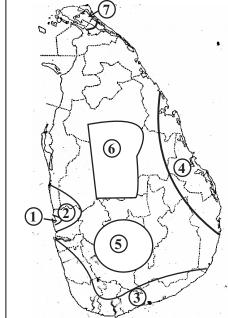
- (i) Name the two countries shown by letters A and B that iorn and steel industry is done. (2 marks)
- (ii) Name the countries shown by letters A, B, C and write a main factor that are influenced to locate the iron and steel industry in those countries, (3 marks)
- (iii) (a) Write 2 main features of iron and steel industry.
  - (b) Explain briefly 2 new trends of the iron and steel industry.

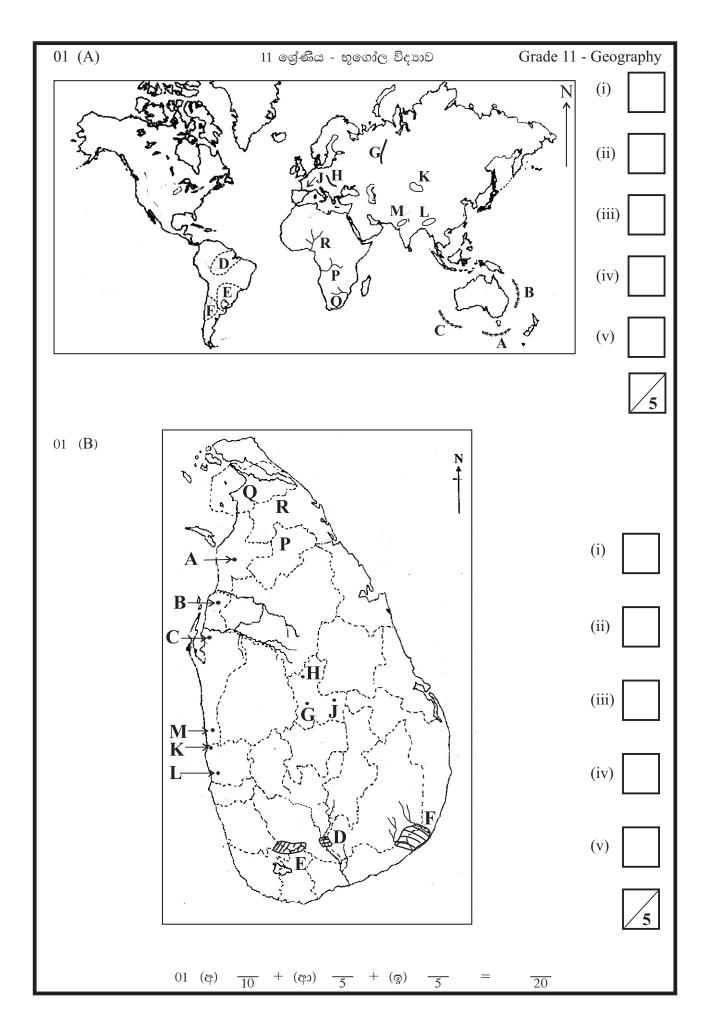
(5 marks)

- 06 Special attention has been paid on livestock farming in Sri Lanka from recent times.
  - (i) Name 2 research centers that are established for the development of the Dairy farming in Sri Lanka. (2 marks)
  - (ii) Write 3 advantages of promoting dairy farming to the economy of Sri Lanka. (3 marks)
  - (iii) (a) Write 2 problems that are faced by farmers who are doing dairy farming.
    - (b) Explain 2 steps that are taken by the government to reduce those problems. (5 marks)
- 07 Due to the effect of green house gases in the atmosphere the rising terrestrial radiation remain in the earth's atmosphere and the atmosphere conducive for the living beings is created on earth due to this phenomenon.
  - (i) How does this greenhouse gases help to the survival of living beings? (2 marks)
  - (ii) Write 2 human activities have affected to increase in global warming. (3 marks)
  - (iii) Explain 2 activities using examples that can be done to minimize climatic changes. (5 marks)
- 08 Even in the past, Sri Lanka has been identified as a tourist attractive country.
  - (i) According to the given map of the tourist zones from 1 to 7 and write the relavent numbers shown by respectively.
    - (a) Ancient cities
    - (b) Greater Colombo (2 marks)
  - (ii) Write 3 facts of importance of the tourist industry affected to the development of the economy of Sri Lanka.

(3 marks)

(iii) Write 3 barriers for the development of the tourist industry in Sri Lanka and explain one of them. (3 marks)





<b>ഇതോ്ල විදන</b> புவியியல் Geography	Đ II II	විහාග අංකය சுட்டெண் Index Number	ශේණිය/Grade :
(01) (අ)			පරීක්ෂකවරයාගේ පුයෝජනය පිණිසයි. பரீட்சகரின் உபயோகத் துக்கு மட்டும் For Examiner's Use Only
(i)			
(ii)			
(iii)			
(iv)			
(v)			
(vi)			
(vii)			
(viii)	(a)		
	(b)		
	(c)		
			10

De	partm	ent	of Pı	ovinci	al Edı	ucation -	- NW	P					Т	hird Te	erm Test - 2019
Gr	ade	11												(	Geography 1/2
								Ans	swers	- Pa	rt ]	[			
04 05 06 07	Ther Low Bios Tem mind Sout Serv Keol Drou 80cm	er m phor pera or ex h Ko ice lin aght	anta re te port orea	1		17 1 C 18 2 A	BAD BA ADC DBA CDA	AMI	,,,,,,	21 22 23 24 25 26 27 28 29	Tr 4 Pa iro di co co C Va	opicc cific i	ring of fire circlees	32 33 34 hu 35 36 37 38	Rubber Rubber
								Ancy	vore	Dan	or	ΤΤ			$(1 \times 40 = 40 \text{ marks})$
								Allsv	vers - Par	_	er	11			
01	(A)	(i)	Va1	ley (01	)	(ii)	Con	cave (0		(ii	i)	Sano	ctuaries fore	est reserve	es (01)
01	(11)			ot path		(v)		ests (01)		(vi	_		dritic (01)	0501050170	35 (01)
		(vii		(01)	()	(viii)		T	(b)	F	-)	(c)	T (03)		(10 marks)
	(B)	`	В	(ii)	D	(iii)	J	(iv)	M	(v)	)	P	( )		,
	(C)	(i)	C	(ii)	E	(iii)	Н	(iv)	K	(v)	)	R			
									Part	t II					
02	(i)	В	-	Ocea	nic cr	rust				D		-	upper ma	ntle	
	(ii)	(a)	C			provicic									
		(b)	•			ith mine			_		_				
			•							orm.	It e	extend	ls with a thi	ckness of	5Km in depth in the
			•			60Km ir				tha n	*00	20020	in the bio - e	muironno	ont
	(iii)	(2)				uousiy d act settle		_	•	_			ural activiti		5111
	(111)	(b)									_		sion. (fact-		ntion 3 = 5)
03	(i)	C, A		ange in	Court	acc iaiia	scupe	, iuiiu u	iegrad	uuioi	1, 50	) II <b>C</b> I O	sion. (idet	2, 405011	prioris s)
	(ii)														
	. ,	(b)	•	use p	estisi	des and v	veedi	sides i	n agri	cultu	ıral	activi	ties.		
			•	add v	ariou	s wastes	from	indust	ries						
			•	relea	se wa	ste in to	water	(2 mai	rks)						
	(iii)	•				omically									
		•	Hel	p to av	oid w	ays that j	pollu	te water	r						
		•								ers a	boı	it the i	importance	of conserv	ving water.
		_	-			ription -									
04	(i)							les of p	lants a	and a	nin	ials, h	uman activi	ities.	
	(11)	(a)				rown so		1							
			wet	zone -	Ked y	ellow p	odsol	1C SO1l							

 $Coastal\ strip\ from\ Puttalam\ to\ Mulativ\ -\ Red\ yellow\ latazole\ soil$ 

- (iii) (a) severe soil erosion
  - lack of the storage of water in the soil
  - soil degradation due to usage of pestisides and weedisides. (2 marks)
  - (b) cultivate cover crops

increase the usage of organic fertilizer

put stone ledges, ect. (2 facts - 2, description - 3 = 5 marks)

#### Grade 11 Geography 2/2

- 05 (i) A Russia B Brazil
  - (ii) Japan for import and export activities, harbour facilities, has a good market.
    - USA Use water in lakes for transportatia
    - UK Harbour facilities (3 marks)
  - (iii) (a) (durability, flexibility) special features of iron and steel
    - can mix with other metel
    - can recycle after using (2 marks)
    - (b) high demand from east asian countries
      - countries that export start to import
      - change the factors that influence to start an industry (2 facts 2, description 3 = 5)
- 06 (i) Ambewela, Kananwila, Walpita (2 marks)
  - (ii) Increase the nutrient level of people
    - Create job opportunities
    - Used lands that can not be used for agriculture.
    - Supply fertilizer for agriculture (3 marks)
  - (iii) food for animals is expensive
    - limited the high quality cows
    - arise problems regarding transportation
    - import high quality cows and distribute (2 facts 2, description 3 = 5)
- 07 (i) For cultivating crops, For growing plants, For growing fish in the ocean (2 marks)
  - (ii) burning fossil fuel, forest degradation, raning animals, desposal of solid waste, burning (2 facts 2, description 1 = 3)
  - (iii) Reduce energy source that release green house gases.
    - Use regeneration energy sources.
    - Spread growing forests.
    - Public transport facilities. (2 facts 2, description 3 = 5)
- 08 (i) 3 Southern coastal area
  - 4 Eastern
  - 5 Central hills
  - 6 Ancien cities  $(\frac{1}{2} \times 4 = 2)$
  - (ii) can gain foreign exchange
    - can find direct and indirect job opportunities
    - develope infrastructure facilities
    - create a market for local products (3 marks)
  - (iii) arise cultural problems
    - spread epidamics
    - less facilities for tourists
    - political unstability
    - high cost for various activities (3 facts 3, description 2 = 5)