

# PROVINCIAL DEPARTMENT OF EDUCATION - NORTH WESTERN PROVINCE

# Second Term Test 2018 GEOGRAPHY

Grade 7 GEOGRAPHY Time: 2 hours

Name / Index No.					
	Part I				
•	Answer all the questions.				
•	Write the correct answer on the given space by selecting from brackets for question no. 1 to				
01	Sri Lanka is located to the				
02	are imaginary lines that extend from North to Sour	th of	the		
	geographical globe. (Latitudes / Longitudes / Poles)				
03	Majority of the surface of the Earth covered with (water / land	l/slop	es)		
04	ocean is the smallest Ocean in the world. (Indian/Atlantic	:/Arcti	ic)		
05	Prominent relief features can be seen in landscape of S	ri Lan	ka		
	(mountainous / Dry zone / West zone)				
•	If the following statements are correct put ( $\checkmark$ ) if not ( $\times$ ) for question No. 06 to 10.				
06	Sri Lanka receives heavy rain from November to January from				
	the North East monsoon winds.	(	)		
07	Koneshowaram Kovil is located in the Jaffna district.	(	)		
08	The Literacy of Sri Lanka is 92% in year 2010.	(	)		
09	Sri Lanka belongs to the temperate climatic zone.	(	)		

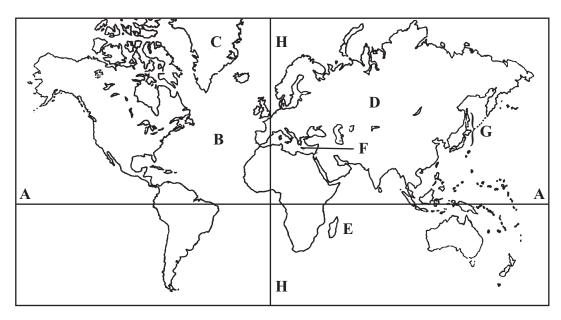
10 Kaits is located near Jaffna peninsular.

•	wr	tte the correct answer on the given space i	orque	Stion no 11 to 15.	
11	The territorial sea limit extends				
12	Caspian sea and Aral sea are located in the continent of				
13	The total land area of Sri Lanka is square kilometers.			square kilometers.	
14	The Earth is in the Polar region				
15	forest which is considered as a world heritage is located in the wet zone of Sri Lanka				
•	Un	derline the most suitable answer for quest	ions n	o. 16 to 20.	
16	The smallest continent of the world is,				
	(1)	Continent of Europe.	(2)	Continent of Antarctic.	
	(3)	Continent of Australia.	(4)	Continent of North America.	
17 Select the correct answer regarding the shape of the Earth.				rth.	
	(1) It is a full sphere.				
	(2)	Equatorial circumference is more than pola	ır circu	imference.	
	(3)	Shown as a hemisphere.			
	(4)	Polar circumference is more than equatoria	l circu	mference.	
18	A r	residual hill in the dry zone is,			
	(1)	Namunukula	(2)	Samanala	
	(3)	Ritigala	(4)	Kirigalpoththa	
19 The mountainous landscape belongs from the sea level to,				l to	
19		1 0			
	(1)	high lands over 500m	(2)	high lands over 100m	
	(3)	high lands over 300m	(4)	high lands over 1000m	
20	The irrigation method that use abundantly for agriculture in the Jaffna Penisular in Sri Lanka is			are in the Jaffna Penisular in Sri Lanka is,	
	(1)	river water	(2)	sweep wells	
	(3)	rain water	(4)	irrigation technology	

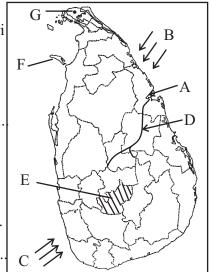
### • Answer 05 questions including the first question.

01 (i) Answer the following questions using the given map of the world.


(06m.)



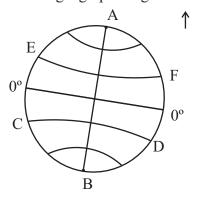
- (1) The letter that shows the equator is .....
- (2) The letter that shows the Atlantic ocean is .....
- (3) The letter that shows the largest island in the world is ......
- (4) The continent that is shown by letter D is ......
- (5) The letter that shows Madagascar island is .....
- (ii) Answer the following questions using the given map of Sri Lanka. (06m.)
  - $(1) \qquad \text{The letter that shows the South West monsoon is } .......$
  - (2) The harbour that is shown by letter A is.....
  - (3) The letter that shows the river Mahaweli is ......
  - (4) The city that is shown by letter E is .....
  - (5) The letter that shows Mannar island is .....
  - (6) The city that is shown by letter G is. .....(06m.)



(iii) According to the nature of the Vegetation which are grown in a Various areas in Sri Lanka help to divide various environmental systems. Following pictures shows the kinds of trees that are grown in those systems. Identify them and name the environmental systems. (04m.)



- 02 (i) There are two kinds of Cultural heritages in Sri Lanka. Write them separately under No. 1 & 2. (08m.)
  - 1. Hikkaduwa beach
  - 2. Waterfalls
  - 3. Customs
  - 4. Literature
  - 5. Sri Maha Bidhiya
    - 6. Hospitality
    - 7. Namal uyana
    - 8. respecting elders
  - (ii) There are various ethnic groups live in Sri Lanka. Sinhala, Tamil, Muslims are main ethnic groups. Write respectively 3 cultural festivals that they celebrate. (03m.)
- of Following is a sketch of the geographical globe. Answer following questions using it.



1. Tangible heritages

2. Intangible heritages

- (1) Name the main longitude shown by AB in this globe. (02m.)
- (2) What is the name for the line shown by  $0^{\circ}$  in this globe? (02m.)
- (3) The main latitude  $0^{\circ}$  divides the Earth into two parts. Name them. (02m.)
- (4) Name the latitude shown by E F letters. (02m.)
- (5) There are 2 ways to show the location of a country. Write those 2 ways. (03m.)

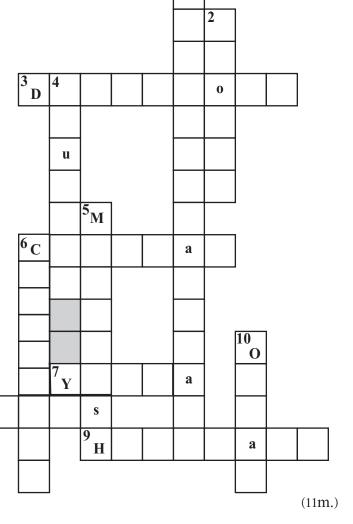
## 04 Complete the puzzle.

#### Across

- (3) A main river in the North Western province.
- (6) The belt that is below 30 meters to mean sea level.
- (7) A season that cultivates paddy.
- (8) These are used as fuel.
- (9) The highest mountain range in the world.

#### Down

- (1) The highest mountain in Sri Lanka.
- (2) These are create through condensed of water vapours in the sky.
- (4) The line that divide the globe into two parts.
- (5) A district in Southern province.
- (6) An important latitude in the Southern hemisphere.
- (10) Water in rivers, streams flows in to this.



- 05 (i) Match the following landscape of Sri Lanka and the specific features of them. (06m.)
  - (a) Landscape of the Hilly region
  - (b) Landscape of the dry zone
  - (c) Landscape of the wet zone
  - (d) Landscape of the Jaffna Penisular
  - (e) Landscape of the Coastal belt

- (1) abundance with limestone soil
- (2) There is a high population
- (3) Receive heavy rainfall
- (4) There are lagoons, bays and points.
- (5) There are many tanks
- (6) There are waterfalls plateaus and mountain ranges
- (ii) A Name 3 major mountain ranges in the hill country of Sri Lanka.

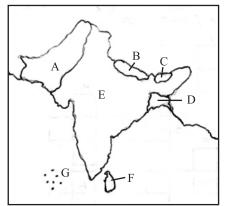
(02...)

B Name 2 waterfalls in the hill country of Sri Lanka.

(02m.)

(03m.)

06	(i)	Following is a map of the South Asian country. Select the country from the brackets and write
		it infront of the letter. (06m.)



(Nepal / Bhutan / Maldives / Sri Lanka / Bangladesh / Pakistan)

A	• • • • • • • • • • • • • • • • • • • •
В	
C	
D	
Е	
F	Sri Lanka
G	

(ii) Complete the blanks of the following paragraph using the given words.

The Earth consists of Oceans and Continents. A large land area surrounded by water Although (3)..... peak is the highest peak in the world and the (4)..... trench is the deepest place in the world. Sri Lanka is an (5)..... in the Indian ocean. (Everest/Island/Mariyana/Atlantic/Pacific/Continent) (05m.)

Sri Lanka is a developing country, it has aquired a higher level of Social development. 07 Following are some factors contributed towards this achievement. Classify them under the given headings.

Ability to obtain a	Ability to obtain a Development of the facilities i	
nutritious meal	the field of medicine and health	educational facilities
eg.:- Increase of energy to resist diseases	Increase in life expectancy	Development of educationa facilities.
1	3	5
2	4	6
		7
		8

- Increase of energy to resist diseases
- Increase of life expectancy
- Increase of living standards
- Acquiring good attitudes

- Increase in physical mental wellbeing
- Increase in life expectancy
- Decrease in infront mortality rate
- Emergence in better employment opportunities.
- Decrease in maternal mortality rate
- Motivation to spend a healthy life
- Development of the literacy level
- (ii) Write three facts that are affected to the higher level of literacy in Sri Lanka.  $(03 \, \text{m.})$

Gra	ade 7	Second Ter	rm Test 2018	GEOGRAPHY
		Answe	er Sheet - Part I	
(01)	South (02)	Longitudes (03) Water	er (04) Arctic (05)	Mountainous area
(06)	<b>√</b> (07) <b>×</b>	(08) ✓ (09) 🗴	(10) ✓ (11) 12 km	(12) Continent of Asia
(13)	65610 km² (14)	Flat (15) Sinharaja	(16) Continent of Australia	(17) (2)
(18)	Ritigala (19)	highlands over 300m	(20) Sweep wells	$(2 \times 20 = 40)$
			Part II	
01	(i) (1) A-A	(2) B	(3) C	(4) Asia
	(5) E	(6) Japanese		(06m.)
	(ii) (1) C	(2) Trincomalee	(3) D	(4) Nuwara Eliya
	(5) F	(6) Jaffna	` '	(06m.)
	(iii) A - Wet zon	ne B - Grasslands	C - Arid zone - throny bushes	D-Mangroves (04m.)
02	(i) • Tangible he	eritages - 1, 2, 5, 7	• Intangible heritages - 3	3, 4, 6, 8 (08m.)
02				0, 4, 0, 6 (00111.)
		esak, Poson, Sinhala & Tam pavali, Sinhala & Tamil No		
	•	•	marks for one each answer)	(03m.)
	• Musiiii - Ka	amazan, mauji, etc., (Orve)	marks for one each answer)	(03111.)
03	(1) Greenwich m	eridian (02m.)	(2) equator (02m.)	
	(3) Northern & So	outhern (02m.)	(4) Tropic of cancer (02	m.)
	(5) Relative and s	specific location $(1\frac{1}{2} \times 2 =$	03)	
04	<u>Down</u>			
	(1) Piduruthala	agala (2) Clouds	(4) equator (5) Mar	tara (6) Capricorn
	(10) Ocean			
	<u>Across</u>			
	(3) Deduruoya	a (6) Coastal (7)	Yala (8) Woods	(9) Himalaya (11m.)
05	(i) (a) Landsc	ape of the hilly region - 6	(b) Landscape of the dr	y zone - 5
		ape of the wet zone - 2, 3	(d) Landscape of the Ja	ffna penisular - 1
		ape of the costal belt - 4	(06m.)	
	• •	or the relavent answer. (03	, and the second	
	Give marks fo	or the relavent answer. (02	2m.)	
06	(i) A - Pakistan	n B - Nepal	C - Buthan	
	D - Bangla	desh E - India	G - Maldives	(06m.)
	(ii) (1) Continents	s (2) Pasific (3)	Everest (4) Mariana (5) I	sland (05m.)
07	(i) • Ability to o	obtain a nutritious meal.		
	•	ase in Physical and mental	welbeing. ★ Increase in li	fe expectancy.
		ent of the facilities in the fi	-	
	* Decre	eae in infant mortality rate	★ Decrease in maternal r	nortality rate
		ent of educational facilities		
	* Increa	ase of living standards	* Emergence in better en	mployment opportunities
	⋆ Acqu	iring good attitudes	* Motivation to spend a	healthy life (08m.)
	(ii) • supply text	books freely	• Free education • s	supply uniform freely (03 m.)