සියලුම හිමිකම් ඇවිරිණි / All Rights Reserved ^{ා අධාාපන} දෙපාර්තමේන්තියි.ඔාෆල් ළහුත් ොදු ඔහු හි පුළු මෙන්තිම කළු පුදුවර්ත මේ ත්තුම තෙවන වාර පරීක්ෂණය - 6 ශේණීය - 2019 Third Term Test - Grade 6 - 2019 Geography Time: 02 hours Part I Answer all the questions. Select the most suitable answer and write it on the given space for question no. 01 to 05. A constitutes a collection of several Grama Niladhari Divisions. 01. (Province, District, Divisional Secretariat) 02. is the largest district in Sri Lanka. (Colombo, Anuradhapura, Kandy) is an element of weather. 03. (Temperature, Relief, Forests) is an effect of irregular use of land. 04. (Reforestration, Soil erosion, Soil conservation) 05. is occurred due to occurring acid rains. (Evaporation, Create aquatic creatures, Soil infertility) If the following statements are correct put '3' if not put '6' for question no. 06 to 10. You can save electricity by, increasing the number of times the door of the refrigerator is opened. 06. We can identify the direction without using the compass. 07. Decrease in temperature in the northern part of Sri Lanka is due to the influence of the dry winds that 08. blow from the Indian Sub- continent. The province is the largest administrative unit in Sri Lanka.) 09. (Weather is the condition of the atmosphere that prevails for a short period of time in a particular area. 10.

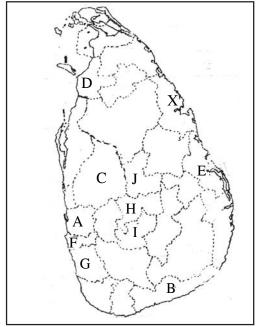
)

(

| I | Select the most suitable 15. | answer and write the le | tter of the answer on the given space | for questic | on no. 11 to | |
|--|--|---|---|---------------|--------------|--|
| | A - Clouds D - Rainfall G - Storm | B - TranspirationE - Surface runoffH - Drainage | C - Photosynthesis F - Breeze I - Evaporation | | | |
| 11. | The name for evapora | ation from plants. | | (|) | |
| 12. | 12. The wind that blows with a lesser speed. | | | |) | |
| 13. | These are created by | (|) | | | |
| 14. The process that the water on land turns into vapour due to the heat of the sun. (| | | |) | | |
| 15. | 5. A main element of weather. | | | |) | |
| l 16. | Write the correct answe | | r question no. 16 to 20. ovides temperature and heat. | | | |
| 17. | The speed of the wind is measured in | | | | | |
| 18. | Producing masks in is famous domestic industry in Sri Lanka. | | | | | |
| 19. | The result of air pollu harmful manner. | tion affect man as well a | as animals and | | in a | |
| 20. | Sri Lanka belongs to the in the world. | he continent of | which | is the larges | st continen | |
| | | I | Part II | | | |
| | | 1 11 41 (1 4 | | | | |

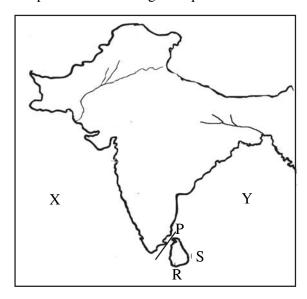
- Answer 5 questions including the first question.
- 01. Study the given district map of Sri Lanka and answer the questions given below.

(A)



- (i) Name the district shown by letter X and write the famous Hindu temple located there.
 - (2 Marks)
- (ii) Name the main administrative city of Sri Lanka and write the letter of the district that this city is located. (2 Marks)
- (iii) Name the district shown by letter B and write the newly built international harbour located in this district. (2 Marks)
- (iv) Write the letter that Kandy is shown by and write the name of the Buddhist religious place located there. (2 Marks)

(B) Study the given map and answer the given questions.



- (i) Name the sea shown by letter X and the bay shown by letter Y. (2 Marks)
- (ii) Write the name of the narrow sea strip that is separated India and Sri Lanka and write the letter that it is shown. (2 Marks)
- (iii) Name the point that is related to measuring length of Sri Lanka and write the letter that it is shown. (2 Marks)
- (iv) What is the direction that Sri Lanka is located to India? (2 Marks)
- 02. (i) Following are some islands in the world and the oceans that they are located. Fill the grid.

| Island | Ocean that it is located | |
|-----------|--------------------------|--|
| Japan | (1) | |
| Newzeland | (2) | |
| (3) | Indian Ocean | |
| British | (4) | |

(4 Marks)

(ii) Fill in the blanks using the relative location of Sri Lanka.

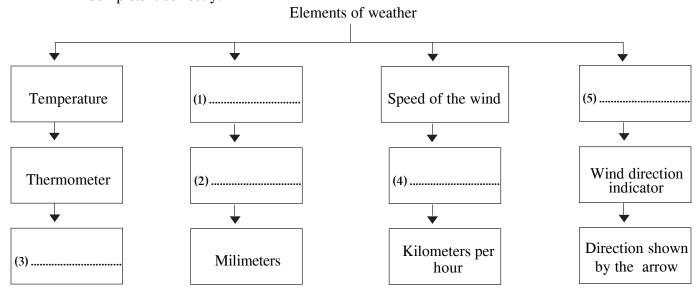
(4 Marks)

(iii) Fill in the blanks regarding the location of Sri Lanka and their affects using the given answers.

| | Location of Sri Lanka | (3 Marks) |
|----------------------------|------------------------|---|
| Influences the climate | Influences the economy | Influences the culture |
| receives monsoonal rains 2 | 1 | various cultural features were added |
| | tourist attraction | 3 |


(temperature is moderated, located in the center of naval route, presence of various religions)

03. (i) Following chart shows the weather elements, equipments and unit that they are measured. Complete it correctly.



(5 Marks)

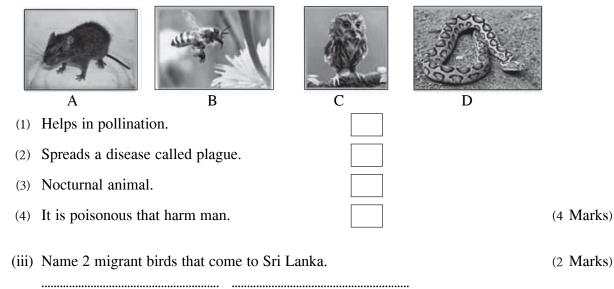
(ii) Following pictures show the houses located in different environments. Match them with the given statement and write the letter of the picture on the given space.



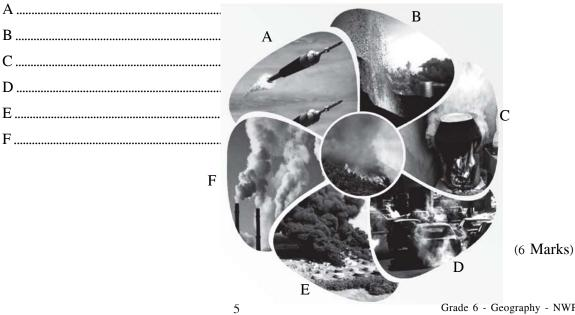
(i) Write 5 uses of plants in the following picture. 04.

| (3) | (4) |
|-----|-----------|
| | (5 Marks) |

(ii) Match the animal and the statements given and write the letter of the animal in the given boxes.



(i) Following are the occasions of air pollution. Name them respectively. 05.



(ii) Name 2 diseases related to the respiratory system due to air pollution.

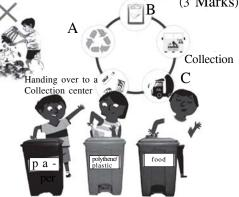
(2 Marks)

(iii) Write 3 results of accurring acid rains.

(3 Marks)

06. (i) Following are the occasions of recycling. Name the occasions shown by letters. A, B, C, D.

(3 Marks)



- (ii) Write and item each that can be made by using following discarded waste material.
 - (a) Coconut shell
 - (b) Electric bulbs
 - (c) Pieces of cloth

(3 Marks)

(iii) Following are some energy sources and occasions where they are used. Name the energy sources that are shown in the following pictures. (5 Marks)






В



C





A - D - B -

E -

C -


07. Complete the puzzel using given clues.

Across

- The largest island in the world. (1)
- (2) An alternative energy source.
- It is necessary for breathing for humans (3)
- An area famous for brassware. (4)
- A natural environment. (5)

Down

- An animal that helps to propagation of (2)seeds.
- Nature of these things can be identified by (6) observing.
- Sri Lanka is located in this ocean, (7)
- Knowing the weather forecast is very (8) important for this man,
- These are abosorbed the solar power and (9) produce the energy.
- It is necessary for the existence of the life of (10)living components.



 $(1 \times 1 = 11 \text{ Marks})$

Answer සියලුම හිමිකම් ඇවිරිණි / All Rights Reserved ා් අධාාපන දෙපාර්තමේන්තු යැඹු in ප්ර**ලාත්**වා ඇතු හු පුළුවූ ජ්රත කම් න්නුම Provincial Department of Education Provincial Department of Education Provincial Department of Education ්ත් අධාාපන දෙපාලාමන්තුම. Provincial prartment of Education, වයම අපෙල් ධාාපන ෙපොර්තුමේන්තුව ත් අධාාපන දෙපාලාමන්තුම Provincial al Department වෙළෙල් සිටුවන් පොර්තුමේන්තුව පළාත් අධභාපන දෙපාර්තමේන්තුව තෙවන වාර පරීක්ෂණය - 6 ශේුණිය - 2019 Third Term Test - Grade 6 - 2019 **Geography - Answer Sheet** Part I 1. **Divisional Secretariat** 6. 5 11. В 16. Sun Anuradhapura 4 F Kilometer per hour 2. 7. 12. 17. 5 3. **Temperature** 8. 13. Α Ambalangoda 18. 4. Soil erosion 9. 4 14. I 19. **Plants** Inferterlity of soil 4 20. 10. 15. D Asia 5. $(2\ 5\ 20\ =\ 40\ Marks)$ Part II 01. (A) (i) Trincomalee - Koneshwaram Kovil Give marks for the correct answers 05. (i) Sri Jayawardhanapura Kotte - F (ii) (ii) Cough, Lung cancer, Catarrh, Asthma, (iii) Hambanthota - Hambanthota harbour Severe headache H (Daladamaligawa) - Temple of the tooth (iv) Water pollution, Destruction of (iii) (B) (i) x -- Arab sea - y - Bay of Bengal aquatic organisms, Destruction of Palk strait - P (ii) forests, Damage to soil. (iii) Dondra head - R (iv) South 06. (i) Give marks for the correct answer. Pacific Ocean 02. (i) (1) (a) Spoons, Curios (ii) Pacific Ocean (2) (b) Lamps Sri Lanka, Maldives, Andaman, (c) Door mats, Cushion covers Nicobar (Give marks for relevant (iii) A -Hydro power answer) B -Wind power (4) Atlantic ocean C - Mineral oil (ii) (1) South (2) North D - Natural gas (3) South east Asia E - Firewood (4) African continent (iii) Give marks for the relevant answer 07. Across Down (page 56) 1.Greenland 2. Bat 2.Biogas 6. Clouds 03. (i) (1) Rainfall (2) Rainguage 7. Indian 3.Oxygen (3) Celsius, Fahrenheit 4. Pilimathalawa 8. Fisherman (4) Anemometer 5.Forest 9. Solar cells (5) Direction of the wind 10. Water (ii) C, B, A, F, E, D Give marks for the relevant 04. (i) answers (ii) (1) B (2) A (3) C (4) D (Avichchiya) Indian pitta, Sivru Hora,

1

(iii)

Paradise Fly Catcher

(Give marks for relevant answer.)