

## PROVINCIAL DEPARTMENT OF EDUCATION NORTH WESTERN PROVINCE

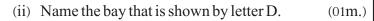
## THIRD TERM TEST - 2018 GEOGRAPHY

Grade 06 GEOGRAPHY Two Hours

N	ame / Index No. :
	PART - I
•	Answer all questions on this paper itself.
•	Select the most suitable answer and write it on the given space. For question no. 01 to 05.
01	is the smallest administrative unit in Sri Lanka. (Divisional Secretariate division / Grama Niladhari division / District)
02.	is a service provided by the government at a concessionary price (Food/clothes/providing medicine)
03.	Thaiwan islands are located in the sea. (Pacific / Arctic / Antartctic)
04.	
05.	is cultivated on the plains. (Coconut/Rubber/Tea)
•	If the following statements are correct put (✓) if not put (×) for question no. 06 to 10.
06.	Identification of a country in relation to the location of Surrounding countries, Continents, Seas
	and Oceans is called the relative location. ()
07.	Increase in temperature in the northern part of Sri Lanka is due to the influence of the dry winds
	that blow from the Indian Sub-continent. ()
08.	The disposal of waste material has not become a problem in the urban environment due to the over
	population and limited space. ()
09.	The main commercial city of Sri Lanka is Colombo. ()
10.	You can see the nature of clouds when you observe them. ()

•	Select the most suitable answer and write it on the dotted lines, for question No. 11 to 15.												
	A - Salveeniya		B - Moniter		C - Frog		D - Bigonia						
		E - Cow		F - Pig		G - Indian pitta	H - Crow-pheasa						
11	Hel	ps paddy cultivation	and	brings an income	to the ho	ouse hold.		()					
12	It is	protected by law.						()					
13	It is	used to produce ene	rgy.					()					
14	For	recasts the weather.						()					
15	5 A migrant bird. (												
•	Underline the most suitable answer for question No. 16 to 20.												
16	Ag	as that wants to grow	plar	nts is,									
	(1)	Oxygen	(2)	Nitrogen	(3)	Helium	(4)	Argan					
17	The	two districts that are	in U	va province are,									
	(1)	Badulla, Monaraga	ıla		(2)	Galle, Monaragal	a						
	(3)	Ampara, Baticola			(4)	Badulla, Nuwara Eliya							
18	Min	eral oil is mostly use	d in S	Sri Lanka for,									
	(1)	preparing food			(2)	producing light							
	(3)	transporting			(4)	Cleaning activities	es						
19	Am	an made landscape o	of you	ır surrounding is,									
	(1)	rivers	(2)	highlands	(3)	Lowlands	(4)	Cultivated lands					
20	The	eriver that located in	India	a is,									
	(1)	Sindu river		•	(2)	Mahaweli river							
	(3)	Godawari river			(4)	Nile river							

- Answer 05 questions including the first question.
- (01) Answer the following questions using the given map.
  - (a) (i) Name the lines that are shown by letters A, B and C. (03m.)



- (iii) Name the island that is shown by letter E. (01m.)
- (iv) Name the continent that is located in the West of Sri Lanka shown by letter F. (01m.)
- (v) What is the Ocean that is in the South of Sri Lanka. (01m.)



(b) Write the suitable answer for the blanks.

Sri Lanka is an Island located to the (i) ....... of India. If belongs to the continents of (ii) ...... which is the largest continent in the world. Sri Lanka is separated from India by a narrow sea strip of (iii) ...... km. It is called as (iv) ...... (04m.)

(c) Side A shows the important places in Sri Lanka and side B shows the reasons for their importance. Match them. (05m.)

A

- 1. Hambanthota
- 2. Anuradhapura
- 3. Nuwara Eliya
- 4. Trincomalee
- 5. Galle

В

- Favorable climate
- Natural harbour
- Dutch fortress
- newly built international harbour
- main administrative city
- historical and cultural value
- (02) Following pictures show the climatic conditions of various places. Answer the questions using them.









A

В

C

D

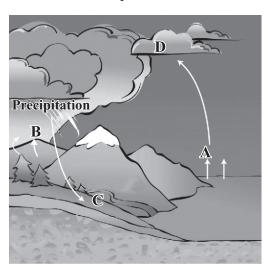
- (i) Write the climatic conditions of pictures shown by A, B, C, D respectively. (04m.)
- (ii) Complete the following table using the elements of weather and the equipment that they measure. (05m.)

	Elements of weather	Measuring equipment
1.		Therometer
2.	Rainfall	
3.	Speed of the wind	
4.	Direction of the wind	
5.		by observing

(iii) Write 02 uses of knowing the weather fore cast for humans.

(02m.)

- (03) Study the following picture related to the process of rainfall and answer the questions.
  - (i) Name the 3 processes that are shown by letters A, B, C. (03m.)
  - (ii) (a) Write the process that is shown by letter D?
    - (b) What is the colour of letter D before the rainfall? (01m.)
  - (iii) Write 02 problems related to the scarcity of water which receives from rain. (04m.)



(04) (i) Following pictures show the various occasions that man used the land as a resource. Name the pictures A, B, C respectively. (03m.)





(03m.)



(ii) Write 03 facts that can be followed to utilize the land around your house effective. (03m.)

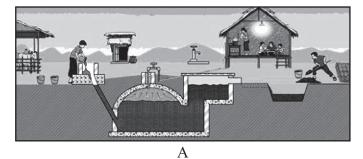
(iii) Side A shows the ways that man utilized the land uneffectively. Side B shows the results of them. Match them and write the suitable letter in the box. (05m.)


I

1.	expand agricultural lands	()	A - Earth slips
2.	mining gems	()	B - Flood


- 5. use pestisides (......) F Soil erasion
- (05) We use various sources of energy to fulfill different needs, from the moment we wake up in the morning.
  - (i) (a) Following pictures show the two energy sources that we use to fulfill various tasks.

    Name A and B respectively. (02m.)






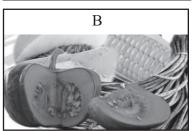
(b) Following picture shows the equipment that we use to save energy. Name it. (04m.)





- (ii) (a) Write 02 things that we can use from home to produce energy from the unit shown by letter A. (02m.)
  - b) Write an advantage and a disadvantage from the energy source shown by letter B. (02m.)
- (iii) Write 02 facts for increasing demand for energy at present. (04m.)

(06) (i) Write the zones shown by letters A, B, C, D where following crops are cultivated and rearing animals. (04m.)









(02m.)

- $(ii) \ \ Write one each industry that is used the following raw materials.$ 
  - (i) Clay -

- (ii) Cement -
- (iii) Fill the following grid using the industries based on traditional technological skills. (05m.)

Industries	Areas					
Masks	1					
2	Radawadunna					
Mats	3					
4	Pilimathalawa					
Furniture	5					

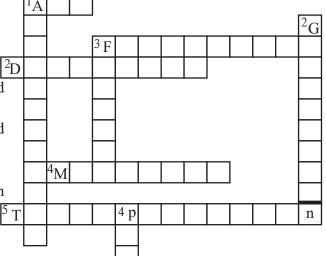
(07) Complete the puzzel.


## Across-

- 1. An essential thing for living beings.
- 2. Destroy harmful insects.
- 3. Can be made from kitchen waste and leaves.
- 4. It spreads diseases like Malerria and Dengue.
- 5. It is a service.
- 6. A district that belong to North Western province.

## Down-

- 1. A historical city of Sri Lanka.
- 2. The largest island in the world.
- 3. Habitats for animals and plants.
- 4. Non decaying thing.
- 5. Bird that beautify the environment.





(11m.)

Gra	ide 0	6			TH	IIRD	TERN	I TES	T 2018						Geogra	phy
ANSWER PAPER - PART I																
(01)	1) Grama Niladhari division					(02) Providine medicine					(03)	Paci	fic	(04)	dry	
(05)	5) Coconut (06) <b>x</b> (07)		✓ (08) <b>x</b>			(09) ✓		(10)	$\checkmark$	(11)	Cow					
(12)	2) monitor (13) salvenia				(14)	frog	(15)	India	n pitta		(16)	2	(17)	1		
(18)	8) 3 (19) 4 (20) 3												$(2 \times 20 = 40 \text{ marks})$			
							I	PART	- II							
01	(a)	(i) A	- Tropi	c of cap	ricorn	B - equator C - Tropic						ofcar	f cancer (03m.)			
	(ii) Bay of Bengal (01m.)					(iii) Madagascar (01m.) (iv) Africa (0				ca (01n	n.)					
		(v) In	ndian (0	lm.)												
	(b)	(i) Sou	th		(1	ii) Asi	a		(iii) 32		(iv)	Palk s	trait (0	4m.)		
	(c)	1. n	ewly bu	ilt inte	rnation	al har	bour		2. H	storica	ıl and c	ultura	l value	;		
		3. F	lavoura	ble clir	nate				4. Na	atural h	arbou	r				
	5. Dutch fortress (05m.)															
02	(i)	A - rai	nx			B-w	za <b>rm</b>		C	cold 8	r mist		D,	wind (04	lm )	
02	` ′		•	2 2 I	Dainau			omom				ion in		`		(05m)
	` ′	(ii) 1. Temperature 2. Rainguage 3. Anemometer 4. Wind direction indicator 5. clouds (05m.)														
	(111)	<ul> <li>(iii) • can organize day today activities effectively. • can protect lives and property from natural disasters.</li> <li>• Fishermen and farmers can manage their activities. (02m.)</li> </ul>														
		• Fish	ermen a	nd farn	ners cai	n man	age the	eir acti	vities. (	)2 <b>m.</b> )						
03	(i) A-Evaporation B-Transpiration C-Surface runoff (03m.)															
	(ii) (a) condenses of water (03m.) (b) dark thick clouds (01m.)															
	(iii) Scarcity of drinking water / arising problem to produce hydro electricity / problem to survival of															
		creatu	res/pro	blem f	or agric	cultura	al and i	ndustr	ial activ	rities / s	spread	diseas	es/un	fertile tl	ne soil (	04m.)
	<b>(*)</b>	creatures / problem for agricultural and industrial activities / spread diseases / unfertile the soil (04m.)														
04	(i) A- for agricultural activities B- construct factories C- for irrigation a															
	(11)	(ii) growing grass on places where is occurred soil erosion / growing covering crops / build stone ledges /												edges /		
			the land			oir dus			_			1.)				
	(111)	1 I	)	2.	- A		3	F	4	I B			5	C (05m	1.)	
05	(i)	(a) B	- Solar	cells			A-B	io gas (	(02m.)							
		<ul> <li>(i) (a) B - Solar cells A - Bio gas (02m.)</li> <li>(ii) C - LED bulbs (Light Emitting Diode) (04m.)</li> </ul>														
	(iii) (a) The kitchen waste, Salvinia, Monochoria, Gliricidia, Straw, Cow dung (02m.)															
	(b) increase the population / increase the demand of consumers / development of industrial activities															
		` ′	levelop									-	•			
0.6	(:)	A 337.	4		D 1				. C	1 1 14		D 1	<i>K</i> 4	•	(0.4	`
06	(i) A-Wet zone B-dry zone C-Coastal belt D-Mountain (ii) • Clay - Pots, roof tiles, bricks • cement - bricks, flower pots												.)			
		-					4~ 0.1	Dls.					-		)	
	(iii) 1. Ambalangoda 2. Cane products 3. Dumbara 4. Brass ware 5. Moratuwa (05m.)															
07	Across-															
	1. Air 2. dragonfly 3. fertilizer 4. Mosquito 5. transportation 6. Puttalam															
	Dow	<u>Down</u> -														
	1. A	Anurad	hapura	2.	Greenl	land	3. f	orests	4.	Polyth	ene :	5. Par	rot			